

Live Oak* 22 15 Crape Myrtle** Crape Myrtle** Red Oak* Red Oak* 12 Red Oak* 10 Red Oak* 16 11

121

Replacement Ratio *Class Two Trees (Ratio 0.7:1) **Class Three Trees (Ratio 0.4:1) ***Significant Trees (Ratio: 1.5:1)

Required Provided

120

2. General Planting Area

3. Special Planting Area

1 Tree / 25 LF of Street Frontage

LF Minus Visibility Triangles/Drives

4. Street Trees

Maple Ave

5 Parkway Planting

6,150

Landscape Site Area (SF)

Trees Required

4 4 Total Trees Provided

Existing Trees to Remain

431 Square Feet Parkway Planting 5' Average Linear Feet Parkway Planting

Landscape Site Area In Front Yard (SF)

General Planting Area In Front Yard (SF

Special Planting Area In Front Yard (SF)

OPEN SPACE TABLE	
UNRESTRICTED OPEN SPACE	10% OF SITE AREA
PRIVATE GRADE LEVEL OPEN SPACE	10% OF SITE AREA
ROOF TERRACE	20% OF ROOF AREA

1" = 20'-0"

LANDSCAPE LEGEND

------ PROPERTY LINE

EXTENTS OF BUILDING ABOVE



CANOPY TREE (5" CAL. MIN.)

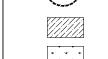


ORNAMENTAL TREE (65 GAL MIN.)

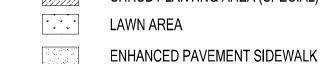


EXISTING TREE TO BE REMOVED

EXISTING TREE TO BE PRESERVED



SHRUB PLANTING AREA (SPECIAL)



LAWN AREA



GROUND-LEVEL OPEN SPACE LANDSCAPE SITE AREAS WITH ENHANCED PAVING MATERIALS FOR SIDEWALKS

PLANTING LOCATION NOTES

TREES CAN BE ADJUSTED OR REMOVED BEYOND LOCATIONS SHOWN ON THIS PLAN IN THE EVENT EXISTING OR PROPOSED UTILITIES OF ANY KIND, TRANSFORMERS, OR GRADE ISSUES CAUSE SUCH LOCATIONS TO BE DETRIMENTAL TO THE TREES LONG TERM GROWTH AND WELFARE.

TREE MITIGATION NOTES

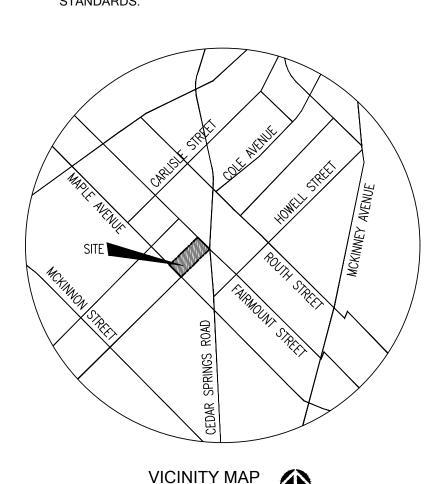
ALL EXISTING SITE TREES TO BE MITIGATED IN ACCORDANCE WITH CITY OF DALLAS ARTICLE X TREE MITIGATION REQUIREMENTS.

SOIL NOTES

ALL TREES WILL BE PLANTED IN SOIL QUANTITIES THAT ARE IN ACCORDANCE WITH CITY OF DALLAS ARTICLE X REQUIREMENTS.

IRRIGATION NOTES

• ALL LANDSCAPE AREAS WILL BE IRRIGATED BY A FULLY AUTOMATIC IRRIGATION SYSTEM. A PERMANENT DRAINAGE WILL BE INSTALLED THAT COMPLIES WITH INDUSTRY STANDARDS.



LANDSCAPE DEVELOPMENT PLAN

2811 Maple Dallas, Texas

Job #: 18069.00 Date: 2020-08-10

Scale: 1"=20'-0" File Name: 18069_LDP.dwg

Drawn by: AES, BAS, ELB Not for regulatory approval, permitting, or construction



